## **ROAD CLOSURE**



## NOTIFICATION OF TEMPORARY ROAD CLOSURE ROAD TRAFFIC REGULATION ACT 1984

**STREET** 

## Park Road, Westhoughton

**DATES** 

26 MAY 2025 for 1 week approx

(end date and duration are subject to change)

**REASON / WORKS** 

## Sewer works

Advertised public notice below Diversion plans (if available) are attached

THE BOROUGH COUNCIL OF BOLTON ROAD TRAFFIC REGULATION ACT 1984 S.14

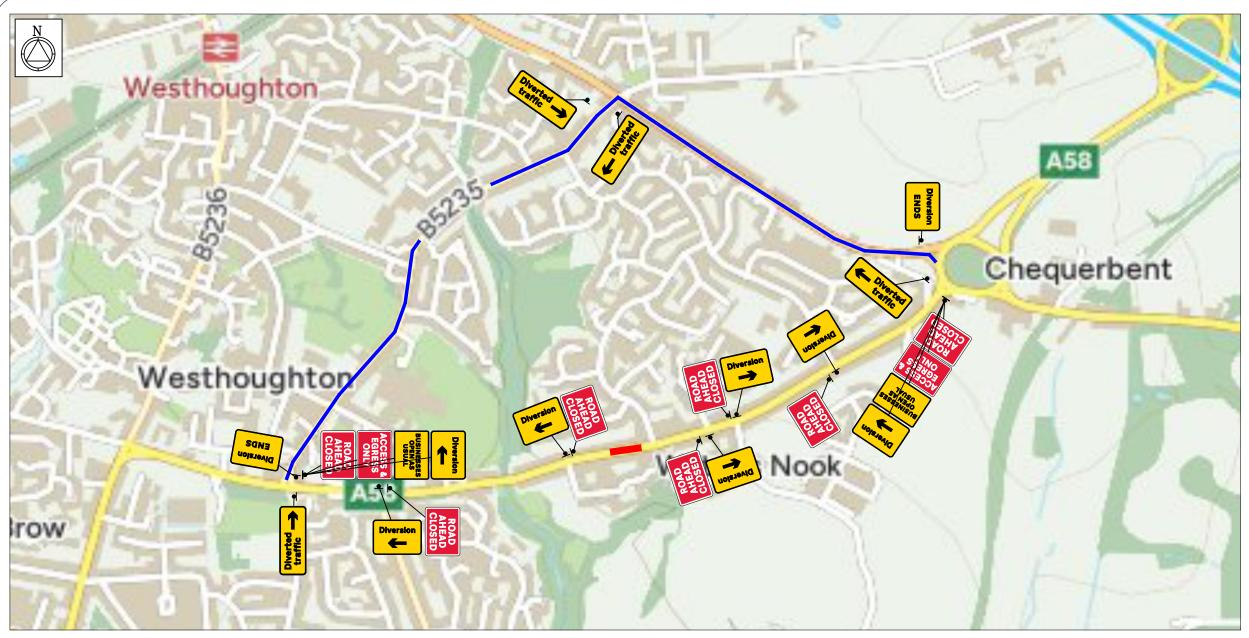
The Council intends to make an order, operative from 26 May 2025 for 1 week approx, the effect of which will be to prohibit all traffic proceeding on Park Road from Captain Lees Rd to Forest Drive, to allow sewer works to take place. Alternate route is via Manchester Rd, Bolton Rd. The Order will end after 18 months or on completion of the works whichever first occurs.

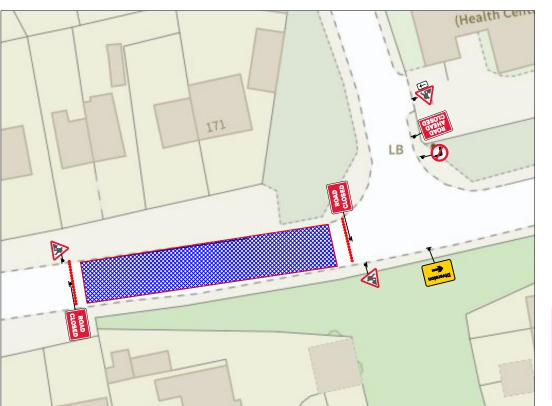
Bolton Council. 5 May 2025.




If your waste or recycling bins are due to be emptied during road or resurfacing works, please present them at the nearest accessible point. This will ensure that your bins can be emptied on the usual collection day.

closures online at bolton.gov.uk/trafficorders







DETAIL B B Single/Dual carriageway 40mph or less - 450mm traffic cones, spacing 1.5m. Single/Dual carriageway 50mph or more - 750mm traffic cones, spacing 1.5m. Dual carriageway national speed limit - 750mm traffic cones, spacing 1.5m, relaxation 3m. Notes:

1) During darkness, warning lights to BS EN 12352:2006 should be provided in accordance with Table A1.3 (Appendix 1). 21 45" lapers have 1.5m spacing, no relaxations.

3) On motorways and NSL AP duals with hard shoulders, 1m cones will be required for both standard and relaxation works for lead tapers and the facing wall of lane changes.

1. All signs and cones to be in accordance with

1. All signs and cones to be in accordance with
Chapter 8 new roads and street works a code of practice (Red book)
2.Works access and egress are indicative, exactlocations to be agreed on site.
3.Safety zones are to be installed as required as shown by the SAFETY ZONE
DIMENSIONS

A6

4. All signs to be located so as not to obscure signs or objects and should be ballasted near to

paniasied real to ground level using sand filled hesslan bags or sign straps. 5. All sign positions are indicative only and must be accurately positioned on site

with good visibility and be clear of and obstructions or vegetation at all times. 6. Drawing not to scale

**DIVERSION ROUTE:** B5235



NOTES:

adrequest@sus.co.uk

Safety Zone

Diversion

TRAFFIC MANAGEMENT NOTES

ROAD CLOSURE :





SPEED OF ROAD: LONGWAYS: 0.5 SIDEWAYS: 0.5 30

Α	Α	
В	В	
С	C	
$\overline{D}$	D	

CLIENT:



Water for the North West

SITE:

171 PARK ROAD WESTHOUGHTON BOLTON BL5

GRID REF: \_---

TITLE: ROAD CLOSURE

TITLE. North decount				
SCALE AT A3:	DATE:	DRAWN:	CHECKED:	
NTS	27/02/2025	JD	JB	
DWG NO: SUS10892		REV NO:	001	